TOWN OF ELIOT INCORPORATED 1810 1333 STATE ROAD ELIOT, MAINE 03903 439-1813

AGENDA ELIOT BOARD OF APPEALS

TYPE OF MEETING: REGULAR MEETING DATE: April 18, 2024

TIME 7:00 P.M. LOCATION: ELIOT TOWN HALL & REMOTE (OPTION)

1. 7:00 PM: ROLL CALL

2. PUBLIC COMMENT PERIOD

- 3. PUBLIC HEARINGS:
 - a) Request from Natural Rocks Spring Water Ice Co., Inc., located at 299 Harold Dow Hignway, Map 37, Lot 3-1 in the Commercial Industrial Zone and Limited Commercial Shoreland Zone to determine, under Section 44-22 of the Eliot Code of Ordinances, possible inconsistencies in the current Shoreline District Boundary Line as it applies to the above property.
- 4. REVIEW AND APPROVE PREVIOUS MINUTES
- 5. OTHER BUSINESS
- 6. ADJOURN

Bill Hamilton, Chairman Board of Appeals

cc: CEO, S/M, BOA MEMBERS

Zoom Link: https://us06web.zoom.us/j/87289888633?pwd=AG7nalTAWessQwssZ37YQvXsfAl7R0.1





February 28, 2024 10380

William Hamilton, Chairman, Board of Appeals Shelly Bishop, Code Enforcement Officer Jeff Brubaker, AICP, Planner Town of Eliot 1333 State Road Eliot, Maine 03903

Digital submittal: sbishop@eliotme.org

Applicant: Natural Rocks Spring Water Ice Co., Inc.

Municipal Code of Ordinances: Sec. 44-22 Interpretation of district boundaries

Subject Property: 299 Harold Dow Highway (Corner Lot at Dow Highway and Julie Lane)

Assessor: Map 37/Lot3-1

Dear Chair Hamilton, Ms. Bishop, Mr. Brubaker, and Board of Appeals members:

On behalf of Natural Rocks Spring Water Ice Co., Inc., Sebago Technics respectfully requests a determination from the Town of Eliot Board of Appeals (BOA) regarding the location of the current Shoreland Zoning district boundary line as it impacts their property at 299 Harold Dow Highway. The property is located in the *Commercial Industrial (CI)* and *Limited Commercial Shoreland Zone*. *Sec.* 44-22-Interpretation of district boundaries of the Eliot Municipal Code of Ordinances states that the BOA is the final authority as to the location of district boundary lines in cases where uncertainty exists. The basis and reasoning for this request for determination are presented in the accompanying information, including maps, photographs, and emails. We understand that a formal application form specific to a zoning boundary determination request does not exist, so the Code Enforcement Officer advised us to address the request in writing and attach all pertinent information in support of a BOA review.

The applicant respectfully requests that the BOA evaluate the shoreland zoning district boundary line based upon the limits of "Freshwater Wetlands >10 Acres" along the easterly line of Julie Lane as shown on the Town of Eliot Official Zoning Map, June 7, 2014, and on the Town website (https://www.eliotmaine.org/sites/g/files/vyhlif4386/f/uploads/zoning map.pdf). As the shoreland zoning district boundary line is based upon the resource boundary, any adjustment to the wetland limits would amend the district boundary line of the *Limited Commercial District* (250' foot offset) on Map 37/Lot 3-1. For reference, the revised edge of the wetlands, as verified by the State, is shown in blue on the enclosed Natural Resource Map.



Per the field investigation by wetland scientist Cole Peters, CG, PWS, Environmental Services Manager of Sebago Technics, and subsequent discussion with the Town Manager, Town Planner, and Jeffrey Kalinch, Assistant Shoreland Zoning Coordinator, Maine Department of Environmental Protection (MDEP), we understand that the BOA is authorized to hear and decide cases involving possible inconsistencies in zoning lines. The applicant believes that after reviewing the information provided, the BOA designation will identify that the district line should be different than what is currently shown on the Official Zoning Map. Cole Peters provides an updated location of the wetlands and 250'-setback in the appended memorandum.

The specifics regarding a revision to the wetland boundary and related Limited Commercial District boundary at this specific location are for the following reasons:

- The segment of forested wetland (PFO1) along Julie Lane is an appendage to the main body of emergent wetland (PEM1) to the south (downstream) along Great Creek and is substantially different in character (vegetative cover type, underlying soil, hydrologic conditions, proximity to stream and slope or gradient). These characteristics contribute to roles or functions of wetlands and the purposes of the Shoreland Zoning Ordinance (Sec 44-1).
- 2. The segment of forested wetland (PFO1) along Julie Lane is not representative of the form or type of wetland subject to the Shoreland Zoning Ordinance (Sec. 44-3):

Freshwater wetland means freshwater swamps, bogs, and similar areas, other than forested wetlands (underline added), which are:... (Sec. 1-2, page CD1:15).

- 3. As established by the current Shoreland Zoning Map, the overlying 250-wide *Limited Commercial District* that relates or is tied to the boundary of "freshwater wetland" encompasses essentially the entirety of Lot 37-1, which is in the *Commercial Industrial District*.
- 4. Land use standards (Section 44-35) applicable to the Limited Commercial District, as established by the current Shoreland Zoning Map, essentially prohibit further development in Lot 37-1, which can otherwise conform to requirements applicable to the Commercial Industrial District.
- 5. Wetlands on Lot 37-1 are not proposed to be filled for contemplated development.

Should the BOA agree with the enclosed memorandum and the State of Maine Department of Environmental Protection's opinion, per the attached December 4, 2023, email from Mr. Kalinich stating that it appears there is a substantial difference between what was mapped and what is currently present on the property, the applicant will then proceed with a formal map amendment and subsequent Planning Board review of a development application for proposed



site improvements in accordance with guidance provided by Town Planner, Jeff Brubaker on January 16, 2024.

We believe that this submittal and fee of \$150.00 (Sec. 45-50) is sufficient for review and determination, as requested. If you have any comments or questions, please do not hesitate to contact me at sfrank@sebagotechnics.com or by telephone at (207) 200-2062. I look forward to hearing from you and presenting the request in person at the next scheduled Board of Appeals meeting.

Sincerely,

SEBAGO TECHNICS, INC.

Shawn M. Frank, P.E.

Shun M Ent

Senior Vice President, Commercial Development

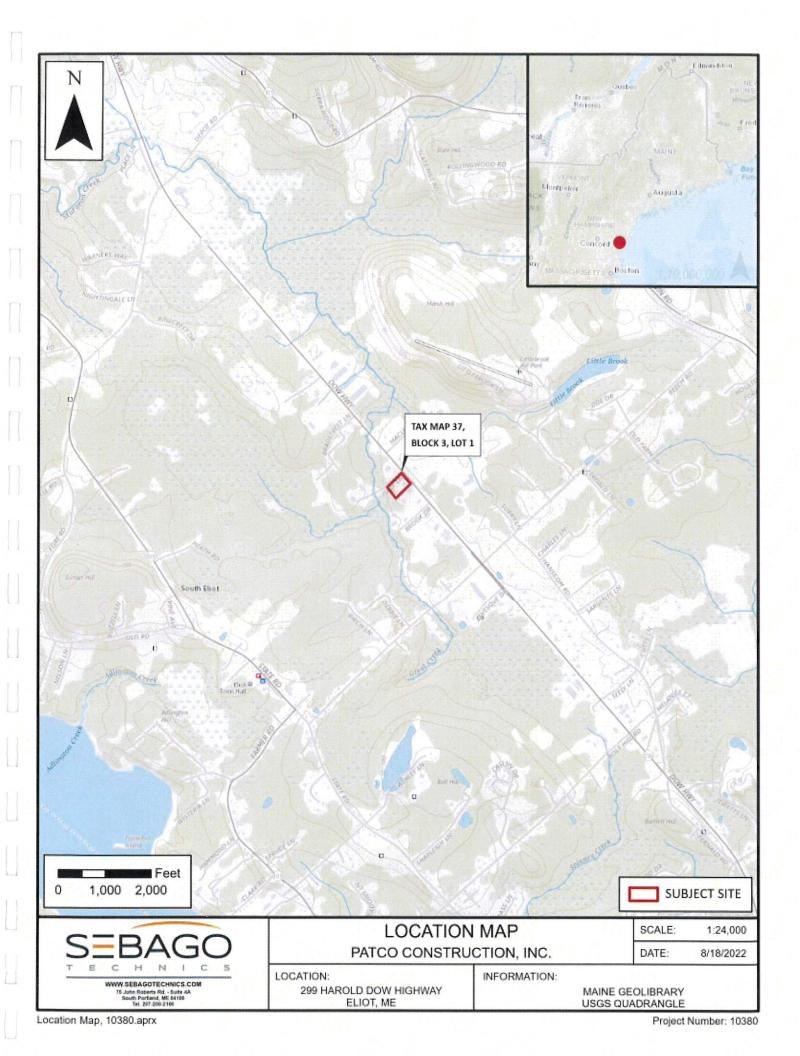
enc.

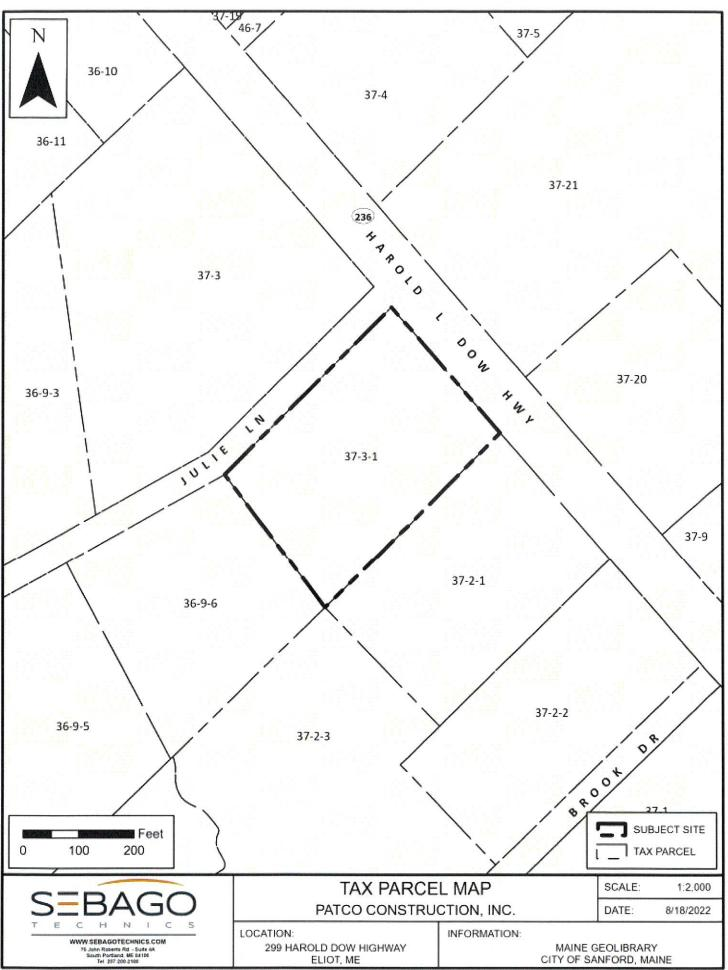
MATURAL ROCKS SPRING WATER IC Immed Symbol Immed Immed Symbol Immed				•										
FALL ROCKS SPRING WATER IC 1	100			ТОРО		.90	5	1.80000					COMM WHSE	
IFAL ROCKS SPRING WATER IC 1	ıstme	Location Adj	Notes							-			Description	
SALE PAICE Suburban Description Desc		G	05-08-1897		CTION	UATION SE			08-18-2003	13,000	SADING DOC			OF 30
It Level 5 Well 1 Paved 2 Suburban Description 1 Description 2 Description			10-08-2014 06-19-2003			12			10.7	130,600 20,000	X36 WALKIN	4		12-11 02-145 02-33
Total Septic 1 Paved 2 Suburban Description 1 Description 2 De	Co	Id Type Is	Date	ts	Comment	-d	-	Comp	Insp Date	Amount		ype		Permit Id
Total SIWell 1 Paved 2 Suburban Description COMMERC. COMMER	NOE L	arcel Value	Total Appraised F					OBO	BMIT BECK	alli Divic pe				
Total Supplementation Paved 2 Suburban Description COMMERC. COM		arcel Value	Special Land Value Total Appraised P Exemption Valuation Method						0				CKS ICE CO	NATURAL RO
Total Code		Value (Bldg) alue (Bldg)	Appraised Ob (B) Appraised Land V		במוכי		I acing		TES	N/O	T VOIT O			000
Total Comment Total To		Value (Bldg)	Appraised Xf (B)		Ratch		Tracing	doop	IEIGHBORK	SSESSING N		Nhha		Nhh
T Level 5 Well 1 Paved 2 Suburban Description COMMERC.	ALUE	'alue (Card)	Appraised Bldg. V						9	0.00	Total			
The continuation The continu					nount			Descriptio	Code	Amount		Description		Year Code
T Level 5 Well 1 Paved 2 Suburban Description Code Appraised Assessed A44,500	29000 Data Co	wledges a visit by a	This signature ackno		S	SME	H				S	XEMPTION	E	
RECORD OF OWNERSHIP C	000	As	Year 0 2021	As	Year 2022			ם ב ם כ	08-22-2012 04-17-2002 02-04-1999 03-19-1996		00	WATER IC 3LE TRUST	CKS SPRING TEVEN V EY REVOCAE	NATURAL RO TISCHNER S' HOSUE AUBF HOSUE AUBF
Table 1 Paved 2 Suburban Description Co	/29,0	SSESSMENTS	PREVIOUS A				SALEP	<u>a</u>	SALE DATE			NERSHIP	ORD OF OW	RE
NAL ROCKS SPRING WATER IC 1 Level 5 Well 1 Paved 2 Suburban Description Code Appraised 444,500 444,500 424,500 425,000	700		1	- A			Pid#	Assoc		37-3-1	PHOTO GIS ID			*
1 Level 5 Well 1 Paved 2 Suburban Description Code Appraised Assess 6 Septic COMMERC. 3160 444,500 44 COM LAND 3160 282,000 28 COMMERC. 3160 2,500							T N.C.	HEAR TIF			STYLE GROSS	03903	≤ ∏	FIIOT
1 Level 5 Well 1 Paved 2 Suburban Description Code Appraised Assess 6 Septic COMMERC. 3160 444,500	282, 2,	282,000 2,500			COM LAI		4	AL	UPPLEMEN	S			L DOW HWY	299 HAROLD
	sessed 444	500	Appra		COMMER	burban	_	1 Paved	ic			WATER IC	CKS SPRING	NATURAL RO

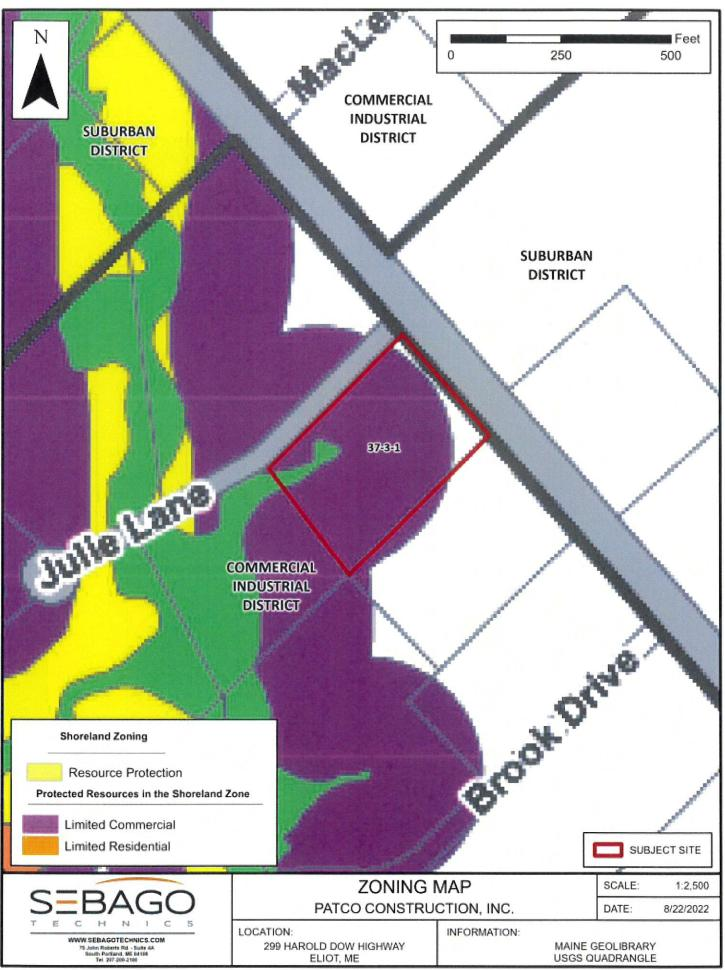
	Code BAS First Floor SDA Store Disc	OB - ON Code Description PAV1 PAVING-ASPH	I oral Batns Heat/AC Frame Type Baths/Plumbing Ceiling/Wall Rooms/Prtns Wall Height % Comn Wall 1st Floor Use:	Interior Floor 1 Interior Floor 2 Heating Fuel Heating Type AC Type Bldg Use Total Rooms Total Bedrms	Occupancy Exterior Wall 1 Exterior Wall 2 Roof Structure Roof Cover Interior Wall 1 Interior Wall 2	Vision ID 1405 Element Style: Model Grade Stories:
	lav b	ption L	00 02 02 06 03 12.00 0.00	02 05 05 3160	1.00 08 25 03 01	1 03 48 18 0
H Gross I iv / I pase Area	BUILDING SUB	OB - OUTBUILDING & YARD ITEMS(L) ription	NONE WOOD FRAME AVERAGE CEIL & WALLS ABOVE AVERAGE	Concr-Finished Oil Hot Water Central COMM WHSE	Wood on Sheath Vinyl Siding Gable/Hip Metal/Tin Drywall/Sheet	CONSTRUCTION DETAIL Cd Description 48 Warehouse 94 Commercial 03 Average
3 4440	-AREA SUM Living Area Living Area 2,352 1 088	0022	Functional C Economic O Trend Facto Condition Condition % Percent Goc PCNLD Dep % Ovr Dep Ovr Con	Year Built Effective > Depreciat Remodel Year Fam Depreciati	Code 3160	
3 444	MARY SEC Floor Area 2,352 1 088	Misc Imp Ovr Misc Imp Ovr Comment Cost to Cure Ovr Cost to Cure Ovr Comment Cost to Cure Ovr Comment Cost to Cure Ovr Comment Cond. Cd % Good Grade 50	Functional Obsol Economic Obsol Trend Factor Condition Condition % Percent Good RCNLD Dep % Ovr Dep Ovr Comment	Year Built Effective Year Built Effective Year Built Remodeled Rating Year Remodeled Depreciation %	8	CONSTRU Element
2	35 ea 1	nment Comment EXTRA FE od Grade	-	7	Description WHSE T/MARKET VALUE	Cd Cd
	Unit Cost Undeprec Value	Alisc Imp Ovr Alisc Imp Ovr Comment Alisc Imp Ovr Comment Alisc Imp Ovr Comment Alisc Imp Ovr Comment Alisc Imp Ovr Alisc Imp Ov	0 0 1 1 86 205,500	1996 2001 G		Bldg # 1 CONSTRUCTION DETAIL (CONTINUED) ament Cd Description
			68 SDA 68	20 68 BAS 24	36	Sec # 1 of 1 Card # 1 of BAS 20
distribution and an artistic and a state of	MATURAL ROCKS LIGICO.		16	24		of 2 Print Date 11/14/2023 2:33:11 P

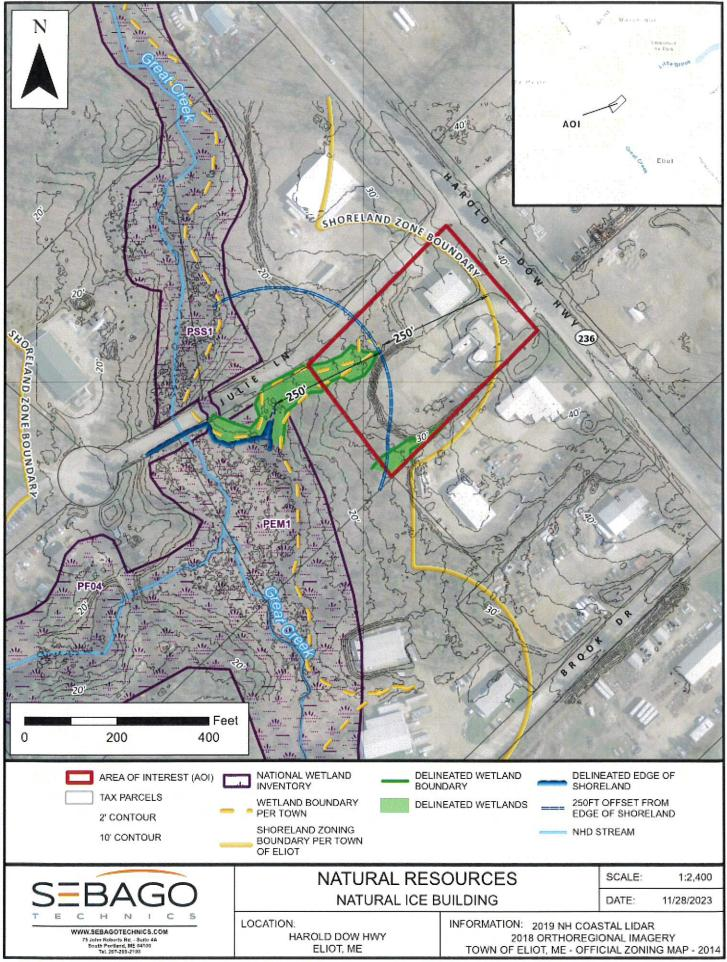
												H		
				The state of the s								7		
2.21 96,100	0	Ē		TOPO	1.000	0.50	<u>و</u>	5 1.80000	2.45	43,560 SF		ISE C/I	COMM WHSE	2 3160
Adj Unit Pric Land Value	Location Adjustment		Notes		Nhbd Ad	Cond. Nbhd.	Site Index	I. Factor	Unit Price	Land Units	Land Type I	Zone		B Use Code
					CTION	LINE VALUATION SECTION	LAND LINE V	L						
i diboori result	- 700		70		Collina	-	\rightarrow	_		, allocativ	000	\dashv	10000	3
STORY Purpost/Besult	IS	d d	Date	ants	Comme	omn	omp Date Comp	te % Comp	Insp Date	Amount Insp Date %	Description	Type I I	Issue Date	Permit Id
729000.00	el Value	Total Appraised Parcel Value	Total Ap	===										
		1 Method	Valuation Method											
729,000	el Value	Exemption	Exemption											
1		Special Land Value	Special L						0110					
282,000	e (Bldg)	Appraised Land Value (Bldg)	Appraise						NOTES	2			1	0001
	ue (Bldg)	Appraised At (B) Value (Bidg) Appraised Ob (B) Value (Bidg)	Appraise	유	Batch		Tracing	KHOOD	B	B B		Nbhd Name	ď	Nbhd
444,500	e (Card)	Appraised Bldg. Value (Card)	Appraise						<u> </u>	0.00	Total			
SUMMARY	APPRAISED VALUE SUMMARY	Al												
				Comm Int	Amount			Description	Code	Amount		Description	le	Year Code
Total 602900	729000 Total 729000 Total To	ture acknowle	729000 This signal	Total	S	HER ASSESSMEN	OTHER !	-			S	EXEMPTIONS		
3160 3160 3160	435,000 165,400 2,500		444,500 282,000 2,500	3160 3160 3160	T	252,000 00 0 1A 65,000 1P	<	002 002 002	04-17-2002 02-04-1999 03-19-1996	9411 0037 7754 0002	-	TISCHNER STEVEN V HOSUE AUBREY REVOCABLE TRUST HOSUE AUBREY	TEVEN V REY REVOC.	TISCHNER STEV HOSUE AUBREY HOSUE AUBREY
Year Code Assessed	Code Assessed	Year Co	Assessed Assessed	Code	Year	PRICE	VII SALE		SALE DATE	-12	3	WNERSHIP	RECORD OF OWNERSHIP	NATION DO
	729,000 729,000	729	Total				Assoc Pid#	Ass		37-3-1	PHOTO GIS ID			
VISION							HEART TIF	THE			STYLE GROSS EFFEC	03903	ME	ELIOT
2,500 ELIOT, ME	2,500 2,5		3160	COM LAND	COMM		PRECINC		SUPPLEMENT		Alt Prol ID	~	L DOW HW	299 HAROLD L DOW HWY
500	500	44	3160	ERC.	COMM				otic	6 Septic		NAT CHAL HOCKS STRING WATER IC	JONO OF AIN	NAI UDAL DI
	d Assessed	Code Appraised	Code	cription	Des	Suburban	HUAD 2	1 Paved	Vell	5 V	1 Level	NEH IC	DOCKE SPRING W	NATION DO

Code First Floor	e: s sing	Exterior Wall 1 Exterior Wall 2 Roof Structure Roof Cover Interior Wall 2 Interior Floor 1 Interior Floor 1 Interior Floor 2 Heating Fuel Heating Type Bldg Use Total Bodrms Total Bedrms Total Baths Heat/AC Frame Type	Style: Model Grade Stories: Occupancy
	nbing 01 ins 01 int 20.00 Vall Jse: OB - OUT	03 01 03 05 03 02 04 04 03 3160	48 94 03 1 1.00
BUILDING SUB-	01 LIGHT 00 NONE 01 LIGHT 20.00 Pription LB Units Unit Price Yr Bit	Pre-finsh Metl Gable/Hip Metal/Tin Drywall/Sheet Concr-Finished Oil Forced Air-Duc Central COMM WHSE NONE	CONSTRUCTION DETAIL Cd Description 48 Warehouse 94 Commercial 03 Average 1.00
BUIL DING SUB-AREA SUMMARY SECTION In Living Area Floor Area Eff Area 4,800 4,800 4,800 4,800	Condition Condit	Code Des 3160 COMM WHSE 3160 COMM WHSE COST / MA RCN Functional Obsol Economic Obsol	CONSTRUCTIO Element Cd
TION Eff Area Unit Cost Undeprec Value 0	t 100 239,000 t ment RA FEATURES(B) Grade Adj Appr. Value	RKET V	N DETAIL (CONTIN Descrip
		60	BAS
	80		80 2 Filli Date 11/14/2023 2:33:12 Fi









From: Kalinich, Jeffrey C < Jeffrey.C.Kalinich@maine.gov>

Sent: Monday, December 4, 2023 2:40 PM **To:** Cole Peters < CPeters@sebagotechnics.com> **Cc:** Shawn Frank < sfrank@sebagotechnics.com>

Subject: RE: [External] Julie Lane, Eliot- Shoreland Zone Map

Cole,

Thanks for the additional photos and information. It appears you are considering all the relevant factors in determining the transition to a forested wetland. It's hard to see with just one photo.

I have not heard from the Town yet.

Jeff

Jeffrey C. Kalinich
Assistant Shoreland Zoning Coordinator
Maine Department of Environmental Protection
312 Canco Road
Portland, Maine 04103
Ph. (207) 615-7044
Fax. (207) 822-6303
www.Maine.gov/dep

1

From: Cole Peters < CPeters@sebagotechnics.com>

Sent: Monday, December 4, 2023 2:14 PM

To: Kalinich, Jeffrey C < <u>Jeffrey.C.Kalinich@maine.gov</u>> **Cc:** Shawn Frank < <u>sfrank@sebagotechnics.com</u>>

Subject: RE: [External] Julie Lane, Eliot- Shoreland Zone Map

EXTERNAL: This email originated from outside of the State of Maine Mail System. Do not click links or open attachments unless you recognize the sender and know the content is safe.

Hi Jeff-

Simillar to the case for Photo 3, yes there is a bit of a transition but ... (I will explain with following photos)



Left (west) of Photo 6.

Right (east) of Photo 6.

Along both (west and east) sides of the narrow finger of wetland along Julie Lane there is a transition from trees > shurbs > emergents that is similar to Photo 3. However, due to the narrow width of the finger, the transition is not as wide or distinct and the red maple tree canopy hangs over the finger from both sides. There is a shrub understory upslope (north) of the covertype boundary identified in Photo 6 but is with overhead tree canopy. On the west side of the finger, based on stumps and remaining sections of log, trees were also recently cut to maintain clearance separation directly below the overhead distribution line along Julie Lane.

Below is an upslope (northward) view of the inverted V shown on the map that marks (pink flag) the transition from emergent (cattail) in foreground to woody (alder and red maple) behind. Distinctly different here also, versus the shrubs along the main stem of wetland along Great Creek (Photo 2), is that the trees and alder are not growing in standing water.



Photo 5 is taken upslope (north) of above and is a view in the opposite direction looking toward Great Creek.

These are the best additional views I have on hand.

Don't hesitate to give me a call if that is simpler way to discuss and understand.

Thank you,

Cole

Cole Peters, Pws, cg

Environmental Division Manager

An Employee-Owned Company
75 John Roberts Rd., Suite 4A, South Portland, ME 04106
Office: 207.200.2100 | Direct: 207.200.2125 | Mobile: 207.671.6781
cpeters@sebagotechnics.com | www.sebagotechnics.com





From: Kalinich, Jeffrey C < Jeffrey.C.Kalinich@maine.gov >

Sent: Monday, December 4, 2023 1:13 PM

To: Cole Peters < <u>CPeters@sebagotechnics.com</u>> **Cc:** Shawn Frank < <u>sfrank@sebagotechnics.com</u>>

Subject: RE: [External] Julie Lane, Eliot- Shoreland Zone Map

Hi Cole,

Thanks for the update. It appears there is a substantial difference between what was mapped and what is currently present. The only question I have is regarding photo 6. From the photo it is difficult to determine if there is a PSS transition between PEM and PFO. Do you have any other photos of this area?

Thanks,

Jeff

Jeffrey C. Kalinich
Assistant Shoreland Zoning Coordinator
Maine Department of Environmental Protection
312 Canco Road
Portland, Maine 04103
Ph. (207) 615-7044
Fax. (207) 822-6303
www.Maine.gov/dep

From: Cole Peters < CPeters@sebagotechnics.com>

Sent: Friday, December 1, 2023 5:11 PM


To: Kalinich, Jeffrey C < <u>Jeffrey.C.Kalinich@maine.gov</u>>
Cc: Shawn Frank < <u>sfrank@sebagotechnics.com</u>>
Subject: RE: Julie Lane, Eliot- Shoreland Zone Map

EXTERNAL: This email originated from outside of the State of Maine Mail System. Do not click links or open attachments unless you recognize the sender and know the content is safe.

Hi Jeff,

I just noticed that when file size was reduced to create the pdf file sent below that on Photo 6, the shape of the yellow line boundary between PFO and PEM was affected also and goes straight across the image.

Below is how Photo 6 was intended to appear where the arcuate line between PFO and PEM corresponds to the inverted V in the blue GPS line on the map accompanying the memo.



Photograph 6: Northward upgradient view from the PEM marsh in foreground with transition to forested PFO wetland that extends along Julie Lane on left.

Enjoy the weekend!

Cole
Cole Peters, PWS, CG
Environmental Division Manager
An Employee-Owned Company
75 John Roberts Rd., Suite 4A, South Portland, ME 04106
Office: 207.200.2100 | Direct: 207.200.2125 | Mobile: 207.671.6781
cpeters@sebagotechnics.com | www.sebagotechnics.com





From: Cole Peters

Sent: Friday, December 1, 2023 1:54 PM

To: 'Kalinich, Jeffrey C' < <u>Jeffrey.C.Kalinich@maine.gov</u>>
Cc: Shawn Frank < <u>sfrank@sebagotechnics.com</u>>
Subject: RE: Julie Lane, Eliot- Shoreland Zone Map

Hi Jeff-

Thank you again for you response below.

As described in my attached memo and displayed on the accompanying map, I have since been to the Site to verify the edge of wetland as well as vegetative covertypes, in comparison to what appears on the Town of Elliot Shoreland Zone Map.

The Department"s input on the relationship between Site conditions and what is displayed on the Town map will be relied on by the Town to make a determination about the extent of Shoreland Zone jurisdiction at Lot 37-3-1.

Please let me know if you have any questions.

Thank you,

Cole

Cole Peters, PWS, CG
Environmental Division Manager
An Employee-Owned Company
75 John Roberts Rd., Suite 4A, South Portland, ME 04106
Office: 207.200.2100 | Direct: 207.200.2125 | Mobile: 207.671.6781
cpeters@sebagotechnics.com | www.sebagotechnics.com





This notice and disclaimer regards the transmittal and use of electronic files generated and forwarded by Sebago Technics, Inc. This message contains confidential information and is intended only for the individual named. If you are not the named addressee, you should not disseminate, distribute or copy this email. Please notify the sender immediately by email if you have received this email by mistake and delete this email from your system. Email transmission cannot be guaranteed to be secure or error-free, as information could be intercepted, corrupted, lost, destroyed, arrive late or incomplete, or contain viruses. The sender, therefore, does not accept liability for any errors or omissions in the contents of this message which arise as a result of email transmission. If verification is required, please request a hard-copy version. The information contained in these electronic files is privileged and confidential and is intended only for the use of the individual or entity stated in the address above. Any dissemination, distribution or copying of these electronic files is strictly prohibited. The recipient of the electronic file acknowledges and consents to the fact that the sender, Sebago Technics, Inc. makes no claim that electronic files are current, accurate or correct. Any use or reuse of the electronic file in any manner whatsoever

From: Kalinich, Jeffrey C < Jeffrey.C.Kalinich@maine.gov >

Sent: Thursday, November 9, 2023 2:46 PM **To:** Cole Peters < <u>CPeters@sebagotechnics.com</u> > **Subject:** RE: Julie Lane, Eliot- Shoreland Zone Map

CAUTION: This email originated from outside of the organization. Do not click links or open attachments unless you recognize the sender and know the content is safe.

Hi Cole,

It was good discussing Eliot's shoreland zoning map in the vicinity of Julie Lane and the Dow Highway. The NWI map raises questions regarding the finger of wetland on Eliot's map along Julie Lane. The finger of wetland mapped on Eliot's map may be something that was missed by the NWI, but identified by the mapper for Eliot. I recommend you verify the edge of the freshwater wetland in that area and compare it to what is mapped by Eliot. If it is significantly different than what is mapped, then Eliot's shoreland map will need to be amended to reflect the correct edge of the freshwater wetland. If it is a matter of identifying the edge of the freshwater wetland on the lot, that may be able to be accomplished as part of the permit review process.

Let me know if you have any additional questions.

Jeff

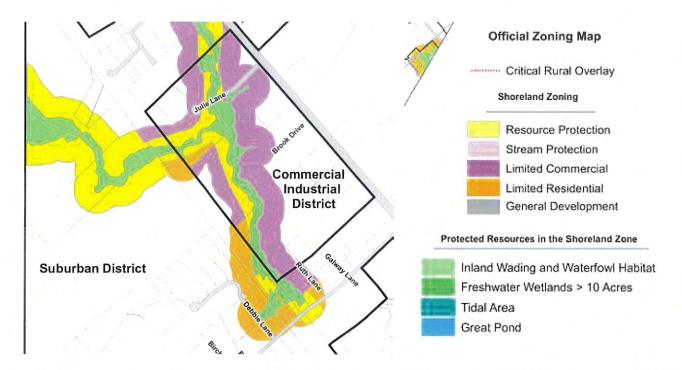
Jeffrey C. Kalinich
Assistant Shoreland Zoning Coordinator
Maine Department of Environmental Protection
312 Canco Road
Portland, Maine 04103
Ph. (207) 615-7044
Fax. (207) 822-6303
www.Maine.gov/dep

From: Cole Peters < CPeters@sebagotechnics.com > Sent: Wednesday, November 8, 2023 11:29 AM

To: Kalinich, Jeffrey C < Jeffrey.C.Kalinich@maine.gov > Subject: Julie Lane, Eliot- Shoreland Zone Map

EXTERNAL: This email originated from outside of the State of Maine Mail System. Do not click links or open attachments unless you recognize the sender and know the content is safe. Hi Jeff,

Thinking about it more after leaving you my voice message today, I thought that you having maps before you would be a good way for us to both be on the same page to discuss mapping near Julie Lane below.



Please call me at your earliest convenience.

Thank you,

Cole

Cole Peters, PWS, CG

Environmental Division Manager

An Employee-Owned Company
75 John Roberts Rd., Suite 4A, South Portland, ME 04106
Office: 207.200.2100 | Direct: 207.200.2125 | Mobile: 207.671.6781
cpeters@sebagotechnics.com | www.sebagotechnics.com





This notice and disclaimer regards the transmittal and use of electronic files generated and forwarded by Sebago Technics, Inc. This message contains confidential information and is intended only for the individual named. If you are not the named addressee, you should not disseminate, distribute or copy this email. Please notify the sender immediately by email if you have received this email by mistake and delete this email from your system. Email transmission cannot be guaranteed to be secure or error-free, as information could be intercepted, corrupted, lost, destroyed, arrive late or incomplete, or contain viruses. The sender, therefore, does not accept liability for any errors or omissions in the contents of this message which arise as a result of email transmission. If verification is required, please request a hard-copy version. The information contained in these electronic files is privileged and confidential and is intended only for the use of the individual or entity stated in the address above. Any dissemination, distribution or copying of these electronic files is strictly prohibited. The recipient of the electronic file acknowledges and consents to the fact that the sender, Sebago Technics, Inc. makes no claim that electronic files are current, accurate or correct. Any use or reuse of the electronic file in any manner whatsoever



Town of Eliott

Shoreland Zone Map

To: Jeff Kalinich, MDEP Shoreland Zoning Unit

From: Cole Peters, PWS

Date: November 21, 2023

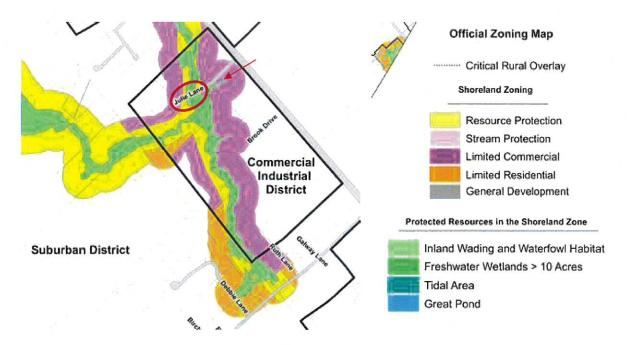
Project: 10380 – 299 Harold Dow Highway

cc: Shawn Frank, PE, Project Manager



Maps and other information presented below are relevant to determining the extent of the Shoreland Zone to the east of Julie Lane in Elliot. Identified below on an excerpt of the Town of Elliot Shoreland Zone Map (6/7/2014) is the specific area of interest (AOI) at the south corner of Julie Lane and Route 236 with an address of 299 Harold Dow Highway (Route 236) designated as Lot 37-3-1. In particular, a determination is requested regarding Shoreland Zoning regulation related to a finger of wetland trending northeast-southwest that is generally parallel to Julie Lane on the north side of Great Creek.

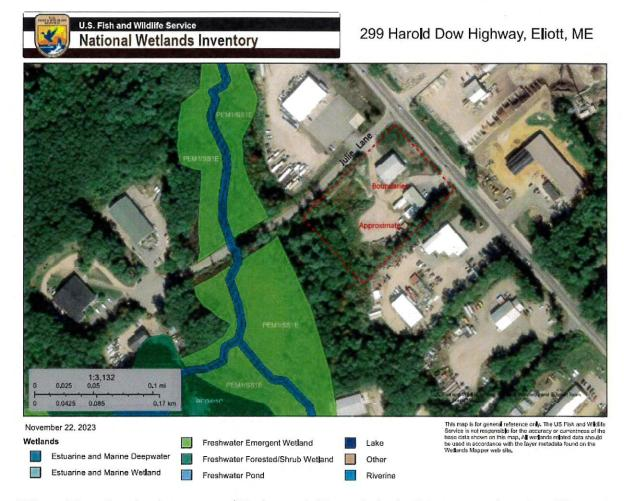
As displayed on the Zoning Map, essentially the entire Lot 37-31-1 is now identified as the Limited Commercial District within 250 ft surrounding the finger of wetland.



Mapping of wetland in the area by the US Fish and Wildlife Service for the National Wetland Inventory (NWI) appears below and generally coincides with the configuration of "Freshwater Wetlands >10 acres" depicted on the Town of Eliott Shoreland Zone Map. In this general area the NWI map identifies two wetland cover types:

PFO4/1C: Seasonally flooded (C), Mixed needle-leaved evergreen (4) / deciduous (1) FOrested Palustrine wetland

PEM1/SS1E: Seasonally flooded/saturated (E), Persistent (1) Emergent, and Deciduous (1), Scrub Shrub Palustrine wetland



Differentiaion of wetland covertypes (FO- forested, SS- scrub shrub, EM- emergent) on the NWI map is relevant to the Town of Eliot Shoreland Zoning Ordinance which states: "Freshwater wetland means freshwater swamps, bogs and similar areas, other than forested wetands" (underline added) where "Forested wetland means a freshwater wetand dominated by woody vegetation that is six meters (approximately 20 feet) tall." (Sec. 1-2) The NWI map is therefore an initial means to identity by vegetationve cover type, wetlands that are forested and not intended to be addressed by the Shoreland Zoning Ordinance.

On November 15, 2023, wetland characteristics including dominant wetland covertype were field reviewed along Julie Lane to evaluate what is displayed on the Zoning and NWI maps. Photographs 1 and 2 display PEM and PSS wetland covertypes along Great Creek that are consistent with NWI mapping. Photograph 3, on the east side of Julie Lane, illustrates a common transition from emergent (PEM), to shrub (PSS) to forested (PFO) covertype that is typical along the edge of many wetlands. Photographs 4 and 5 display forested wetland (PFO) throughout the finger of wetland displayed on the Zoning Map or to the north and upslope from the main body of the non-forested (PEM and PSS) wetland along Great Creek. Photograph 6 presents an upslope (northward) view along the length of the finger of wetland on the Zoning Map and identifies an abrupt distinct boundary between herbaceous emergent vegetation and woody vegetation.

During the field review, the boundary of wetland initiially identified at 299 Harold Dow Highway (Lot 37-3-1) was extended within the finger along Julie Lane down to the confluence with the larger wetland along Great Creek. This offsite extension of wetland was located with a submeter accuracy GPS (global position system) unit and appears on the attached map. The map also displays the NWI wetlands (purple) as well as the extent of wetland (including the finger along Julie Lane) on the Shoreland Zone map (orange). Within the extended area of delineation, the boundary (solid blue line) between the PEM and woody PFO wetland appearing on Photograph 6 is also displayed. As shown on the map, a 250 ft offset (dashed blue line) from this PFO-PEM boundary is therefore approximately 250 ft to the southwest or downslope of the Shoreland Zone identified on the Town Zoning Map.

Sebago Technics has met with the Eliot Town Manager and Town Planner to discuss updating the extent of the Shoreland Zone on the east side of Julie Lane in relation to Lot 37-3-1. Site conditions and the relationship to the NWI and the Zoning maps have also been discussed with the Town Code Enforcement Officer.

The Town of Eliot will rely on a determination from the Maine Department of Environmental Protection in order to update the extent of the Shoreland Zone as described above and as displayed by the blue lines on the attached map.



Photograph 1: Overview of cattail marsh (NWI- Palustrine Emergent Wetland/PEM) along Great Creek on the east side of Julie Lane (at left).



Photograph 2: Overview of shrub swamp (NWI- Palustrine Scrub Shrub Wetland/PSS) along Great Creek on the west side of Julie Lane (at right).



Photograph 3: Eastward view at location marked by arrow in Photo 1 showing bands of forested (PFO) and scrub shrub (PSS) wetland that fringe the cattail marsh (PEM).



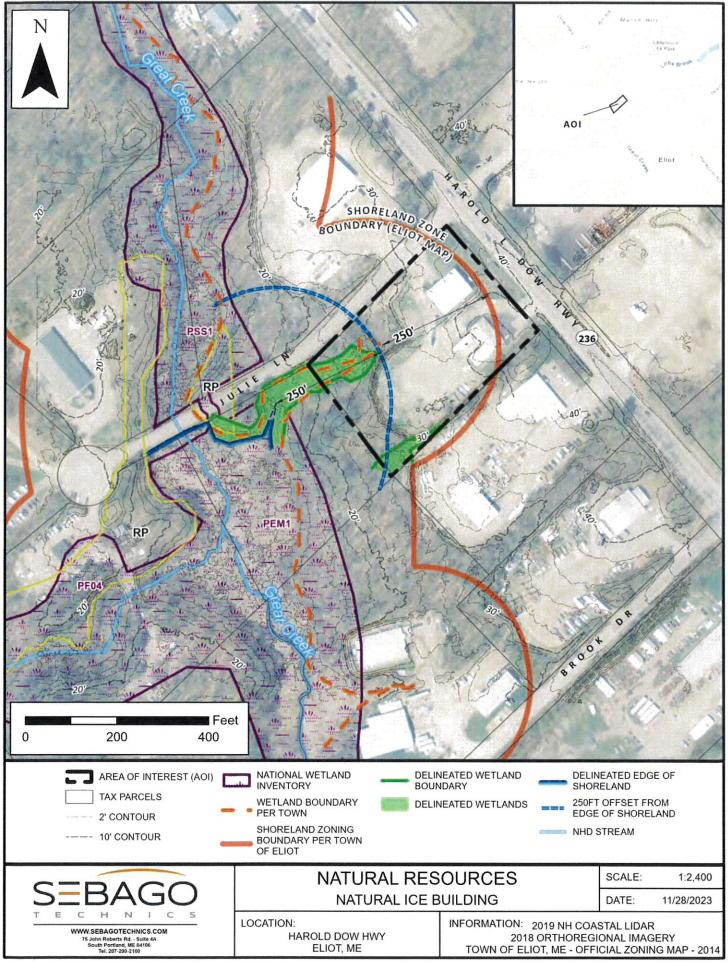
Photograph 4: View upslope (north) of Photo 2 showing forested PFO wetland along east side of Julie Lane at left. Trees have been cut in this area to maintain operation clearance requirements or the electrical distribution line at upper left corner.



Photograph 5: Downgradient view from north end of wetland along Julie Lane with X marking tree stump.



Photograph 6: Northward upgradient view from the PEM marsh in foreground with yellow line marking transition to forested PFO wetland that extends along Julie Lane on left.



TOWN OF ELIOT MAINE



Board of Appeals 1333 State Road Eliot ME, 03903

PUBLIC HEARING NOTICE

AUTHORITY: Eliot, Maine Board of Appeals

PLACE: Town Hall (1333 State Rd.) with Remote Option

DATE OF HEARING: April 18, 2024

TIME: 7:00PM

Notice is hereby given that the Board of Appeals of the Town of Eliot, Maine will hold a public hearing on Thursday, April 18, 2024 at 7:00 PM for the following:

Request from Natural Rocks Spring Water Ice Co., Inc., located at 299 Harold Dow Highway, Map 37, Lot 3-1 in the Commercial Industrial Zone and Limited Commercial Shoreland Zone to determine, under Section 44-22 of the Eliot Code of Ordinances, possible inconsistencies in the current Shoreline District Boundary Line as it applies to the above property.

Interested persons may be heard and written communication received regarding the proposed application at this public hearing. The application is on file and available for review in the Land Use Office at Eliot Town Hall, 1333 State Road, Eliot, ME 03903. The meeting agenda and information on how join the remote Zoom meeting will be posted on the web page at eliotmaine.org. Town Hall is accessible for persons with disabilities.

Town of Eliot PUBLIC HEARING NOTICE

AUTHORITY: Eliot, Maine Board of Appeals

PLACE: Town Hall, 1333 State Rd., with Remote Option

DATE OF HEARING: April 18, 2024

TIME: 7:00PM

Notice is hereby given that the Board of Appeals of the Town of Eliot, Maine will hold a public hearing on Thursday, April 18, 2024 at 7:00 PM for the following:

Request from Natural Rocks Spring Water Ice Co., Inc., located at 299 Harold Dow Highway, Map 37, Lot 3-1 in the Commercial Industrial Zone and Limited Commercial Shoreland Zone to determine, under Section 44-22 of the Eliot Code of Ordinances, possible inconsistencies in the current Shoreline District Boundary Line as it applies to the above property.

Interested persons may be heard and written communication received regarding the proposed application at this public hearing. The application is on file and available for review in the Land Use Office at Eliot Town Hall, 1333 State Road, Eliot, ME 03903. The meeting agenda and information on how to join the remote Zoom meeting will be posted on the web page at eliotmaine.org. Town Hall is accessible for persons with disabilities.

BLACK HAWK HOLDINGS LLC 36 WILSON ST WILTON, NH 03086 SLATE HILL RECYCLING LLC 171 YORK WOODS RD SOUTH BERWICK, ME 03908

CRESTA, RALPH J CRESTA, KATHERINE A 295 WEST RD PORTSMOUTH, NH 03801

DJR REAL ESTATE LLC C/O DANA BREARLEY 290 HAROLD L DOW HWY ELIOT, ME 03903

GORANSSON, PAUL GORANSSON, HLEN 255 DEPOT RD ELIOT, ME 03903

HERITAGE OPERATING LP AMERIGAS PROPANE LP C/O THE ALBANO GROUP PO BOX 1240 MANCHESTER, NH 03105

JULIE LANE LLC 113 GOVERNMENT ST KITTERY, ME 03904

LORON LLC 44 RIVERVIEW DR ELIOT, ME 03903

MORIARTY, MARIE 23 LANDING DR METHUEN, MA 01844-5825

PAOLUCCI REALTY TRUST PETER J & CARMEN S PAUL T 291 HAROLD L DOW HWY ELIOT, ME 03903

REGAL HOLDINGS LLC 13 ELDREDGE RD ELIOT, ME 03903



Town of Eliott

Shoreland Zone Map

To: Jeff Kalinich, MDEP Shoreland Zoning Unit

From: Cole Peters, PWS

Date: November 21, 2023


Project: 10380 – 299 Harold Dow Highway

cc: Shawn Frank, PE, Project Manager



Maps and other information presented below are relevant to determining the extent of the Shoreland Zone to the east of Julie Lane in Elliot. Identified below on an excerpt of the Town of Elliot Shoreland Zone Map (6/7/2014) is the specific area of interest (AOI) at the south corner of Julie Lane and Route 236 with an address of 299 Harold Dow Highway (Route 236) designated as Lot 37-3-1. In particular, a determination is requested regarding Shoreland Zoning regulation related to a finger of wetland trending northeast-southwest that is generally parallel to Julie Lane on the north side of Great Creek.


As displayed on the Zoning Map, essentially the entire Lot 37-31-1 is now identified as the Limited Commercial District within 250 ft surrounding the finger of wetland.



Mapping of wetland in the area by the US Fish and Wildlife Service for the National Wetland Inventory (NWI) appears below and generally coincides with the configuration of "Freshwater Wetlands >10 acres" depicted on the Town of Eliott Shoreland Zone Map. In this general area the NWI map identifies two wetland cover types:

PFO4/1C: Seasonally flooded (C), Mixed needle-leaved evergreen (4) / deciduous (1) FOrested Palustrine wetland

PEM1/SS1E: Seasonally flooded/saturated (E), Persistent (1) Emergent, and Deciduous (1), Scrub Shrub Palustrine wetland



Differentiaion of wetland covertypes (FO- forested, SS- scrub shrub, EM- emergent) on the NWI map is relevant to the Town of Eliot Shoreland Zoning Ordinance which states: "Freshwater wetland means freshwater swamps, bogs and similar areas, other than forested wetands" (underline added) where "Forested wetland means a freshwater wetand dominated by woody vegetation that is six meters (approximately 20 feet) tall." (Sec. 1-2) The NWI map is therefore an initial means to identity by vegetationve cover type, wetlands that are forested and not intended to be addressed by the Shoreland Zoning Ordinance.

On November 15, 2023, wetland characteristics including dominant wetland covertype were field reviewed along Julie Lane to evaluate what is displayed on the Zoning and NWI maps. Photographs 1 and 2 display PEM and PSS wetland covertypes along Great Creek that are consistent with NWI mapping. Photograph 3, on the east side of Julie Lane, illustrates a common transition from emergent (PEM), to shrub (PSS) to forested (PFO) covertype that is typical along the edge of many wetlands. Photographs 4 and 5 display forested wetland (PFO) throughout the finger of wetland displayed on the Zoning Map or to the north and upslope from the main body of the non-forested (PEM and PSS) wetland along Great Creek. Photograph 6 presents an upslope (northward) view along the length of the finger of wetland on the Zoning Map and identifies an abrupt distinct boundary between herbaceous emergent vegetation and woody vegetation.

During the field review, the boundary of wetland initiially identified at 299 Harold Dow Highway (Lot 37-3-1) was extended within the finger along Julie Lane down to the confluence with the larger wetland along Great Creek. This offsite extension of wetland was located with a submeter accuracy GPS (global position system) unit and appears on the attached map. The map also displays the NWI wetlands (purple) as well as the extent of wetland (including the finger along Julie Lane) on the Shoreland Zone map (orange). Within the extended area of delineation, the boundary (solid blue line) between the PEM and woody PFO wetland appearing on Photograph 6 is also displayed. As shown on the map, a 250 ft offset (dashed blue line) from this PFO-PEM boundary is therefore approximately 250 ft to the southwest or downslope of the Shoreland Zone identified on the Town Zoning Map.

Sebago Technics has met with the Eliot Town Manager and Town Planner to discuss updating the extent of the Shoreland Zone on the east side of Julie Lane in relation to Lot 37-3-1. Site conditions and the relationship to the NWI and the Zoning maps have also been discussed with the Town Code Enforcement Officer.

The Town of Eliot will rely on a determination from the Maine Department of Environmental Protection in order to update the extent of the Shoreland Zone as described above and as displayed by the blue lines on the attached map.



Photograph 1: Overview of cattail marsh (NWI- Palustrine Emergent Wetland/PEM) along Great Creek on the east side of Julie Lane (at left).



Photograph 2: Overview of shrub swamp (NWI- Palustrine Scrub Shrub Wetland/PSS) along Great Creek on the west side of Julie Lane (at right).



Photograph 3: Eastward view at location marked by arrow in Photo 1 showing bands of forested (PFO) and scrub shrub (PSS) wetland that fringe the cattail marsh (PEM).




Photograph 4: View upslope (north) of Photo 2 showing forested PFO wetland along east side of Julie Lane at left. Trees have been cut in this area to maintain operation clearance requirements or the electrical distribution line at upper left corner.



Photograph 5: Downgradient view from north end of wetland along Julie Lane with X marking tree stump.



Photograph 6: Northward upgradient view from the PEM marsh in foreground with yellow line marking transition to forested PFO wetland that extends along Julie Lane on left.







February 28, 2024 10380

William Hamilton, Chairman, Board of Appeals Shelly Bishop, Code Enforcement Officer Jeff Brubaker, AICP, Planner Town of Eliot 1333 State Road Eliot, Maine 03903

Digital submittal: sbishop@eliotme.org

Applicant: Natural Rocks Spring Water Ice Co., Inc.

Municipal Code of Ordinances: Sec. 44-22 Interpretation of district boundaries

Subject Property: 299 Harold Dow Highway (Corner Lot at Dow Highway and Julie Lane)

Assessor: Map 37/Lot3-1

Dear Chair Hamilton, Ms. Bishop, Mr. Brubaker, and Board of Appeals members:

On behalf of Natural Rocks Spring Water Ice Co., Inc., Sebago Technics respectfully requests a determination from the Town of Eliot Board of Appeals (BOA) regarding the location of the current Shoreland Zoning district boundary line as it impacts their property at 299 Harold Dow Highway. The property is located in the *Commercial Industrial (CI)* and *Limited Commercial Shoreland Zone*. *Sec.* 44-22-Interpretation of district boundaries of the Eliot Municipal Code of Ordinances states that the BOA is the final authority as to the location of district boundary lines in cases where uncertainty exists. The basis and reasoning for this request for determination are presented in the accompanying information, including maps, photographs, and emails. We understand that a formal application form specific to a zoning boundary determination request does not exist, so the Code Enforcement Officer advised us to address the request in writing and attach all pertinent information in support of a BOA review.

The applicant respectfully requests that the BOA evaluate the shoreland zoning district boundary line based upon the limits of "Freshwater Wetlands >10 Acres" along the easterly line of Julie Lane as shown on the Town of Eliot Official Zoning Map, June 7, 2014, and on the Town website (https://www.eliotmaine.org/sites/g/files/vyhlif4386/f/uploads/zoning map.pdf). As the shoreland zoning district boundary line is based upon the resource boundary, any adjustment to the wetland limits would amend the district boundary line of the *Limited Commercial District* (250' foot offset) on Map 37/Lot 3-1. For reference, the revised edge of the wetlands, as verified by the State, is shown in blue on the enclosed Natural Resource Map.



Per the field investigation by wetland scientist Cole Peters, CG, PWS, Environmental Services Manager of Sebago Technics, and subsequent discussion with the Town Manager, Town Planner, and Jeffrey Kalinch, Assistant Shoreland Zoning Coordinator, Maine Department of Environmental Protection (MDEP), we understand that the BOA is authorized to hear and decide cases involving possible inconsistencies in zoning lines. The applicant believes that after reviewing the information provided, the BOA designation will identify that the district line should be different than what is currently shown on the Official Zoning Map. Cole Peters provides an updated location of the wetlands and 250'-setback in the appended memorandum.

The specifics regarding a revision to the wetland boundary and related Limited Commercial District boundary at this specific location are for the following reasons:

- The segment of forested wetland (PFO1) along Julie Lane is an appendage to the main body of emergent wetland (PEM1) to the south (downstream) along Great Creek and is substantially different in character (vegetative cover type, underlying soil, hydrologic conditions, proximity to stream and slope or gradient). These characteristics contribute to roles or functions of wetlands and the purposes of the Shoreland Zoning Ordinance (Sec 44-1).
- 2. The segment of forested wetland (PFO1) along Julie Lane is not representative of the form or type of wetland subject to the Shoreland Zoning Ordinance (Sec. 44-3):

Freshwater wetland means freshwater swamps, bogs, and similar areas, other than forested wetlands (underline added), which are:... (Sec. 1-2, page CD1:15).

- 3. As established by the current Shoreland Zoning Map, the overlying 250-wide *Limited Commercial District* that relates or is tied to the boundary of "freshwater wetland" encompasses essentially the entirety of Lot 37-1, which is in the *Commercial Industrial District*.
- 4. Land use standards (Section 44-35) applicable to the Limited Commercial District, as established by the current Shoreland Zoning Map, essentially prohibit further development in Lot 37-1, which can otherwise conform to requirements applicable to the Commercial Industrial District.
- 5. Wetlands on Lot 37-1 are not proposed to be filled for contemplated development.

Should the BOA agree with the enclosed memorandum and the State of Maine Department of Environmental Protection's opinion, per the attached December 4, 2023, email from Mr. Kalinich stating that it appears there is a substantial difference between what was mapped and what is currently present on the property, the applicant will then proceed with a formal map amendment and subsequent Planning Board review of a development application for proposed



site improvements in accordance with guidance provided by Town Planner, Jeff Brubaker on January 16, 2024.

We believe that this submittal and fee of \$150.00 (Sec. 45-50) is sufficient for review and determination, as requested. If you have any comments or questions, please do not hesitate to contact me at sfrank@sebagotechnics.com or by telephone at (207) 200-2062. I look forward to hearing from you and presenting the request in person at the next scheduled Board of Appeals meeting.

Sincerely,

SEBAGO TECHNICS, INC.

Shawn M. Frank, P.E.

Shun M Ent

Senior Vice President, Commercial Development


enc.


MATURAL ROCKS SPRING WATER IC Immed Symbol Immed Immed Symbol Immed				•										
FALL ROCKS SPRING WATER IC 1	100			ТОРО		.90	5	1.80000					COMM WHSE	
IFAL ROCKS SPRING WATER IC 1	ıstme	Location Adj	Notes							-			Description	
SALE PAICE Suburban Description Desc		G	05-08-1897		CTION	UATION SE			08-18-2003	13,000	SADING DOC			OF 30
It Level 5 Well 1 Paved 2 Suburban Description 1 Description 2 Description			10-08-2014 06-19-2003			12			10.7	130,600 20,000	X36 WALKIN	4		12-11 02-145 02-33
Total Septic 1 Paved 2 Suburban Description 1 Description 2 De	Co	Id Type Is	Date	ts	Comment	-d	-	Comp	Insp Date	Amount		ype		Permit Id
Total SIWell 1 Paved 2 Suburban Description COMMERC. COMMER	NOE L	arcel Value	Total Appraised F					OBO	BMIT BECK	alli Divic pe				
Total Supplementation Paved 2 Suburban Description COMMERC. COM		arcel Value	Special Land Value Total Appraised P Exemption Valuation Method						0				CKS ICE CO	NATURAL RO
Total Code		Value (Bldg) alue (Bldg)	Appraised Ob (B) Appraised Land V		במוכי		I acing		TES	N/O	T VOIT O			000
Total Comment Total To		Value (Bldg)	Appraised Xf (B)		Ratch		Tracing	doop	IEIGHBORK	SSESSING N		Nhha		Nhh
T Level 5 Well 1 Paved 2 Suburban Description COMMERC.	ALUE	'alue (Card)	Appraised Bldg. V						9	0.00	Total			
The continuation The continu					nount			Descriptio	Code	Amount		Description		Year Code
T Level 5 Well 1 Paved 2 Suburban Description Code Appraised Assessed A44,500	29000 Data Co	wledges a visit by a	This signature ackno		S	SME	H				S	XEMPTION	E	
RECORD OF OWNERSHIP C	000	As	Year 0 2021	As	Year 2022			ם ב ם כ	08-22-2012 04-17-2002 02-04-1999 03-19-1996		00	WATER IC 3LE TRUST	CKS SPRING TEVEN V EY REVOCAE	NATURAL RO TISCHNER S' HOSUE AUBF HOSUE AUBF
Table 1 Paved 2 Suburban Description Co	/29,0	SSESSMENTS	PREVIOUS A				SALEP	<u>a</u>	SALE DATE			NERSHIP	ORD OF OW	RE
NAL ROCKS SPRING WATER IC 1 Level 5 Well 1 Paved 2 Suburban Description Code Appraised 444,500 444,500 424,500 425,000	700		1	- A			Pid#	Assoc		37-3-1	PHOTO GIS ID			*
1 Level 5 Well 1 Paved 2 Suburban Description Code Appraised Assess 6 Septic COMMERC. 3160 444,500 44 COM LAND 3160 282,000 28 COMMERC. 3160 2,500							T N.C.	HEAR TIF			STYLE GROSS	03903	≤ ∏	FIIOT
1 Level 5 Well 1 Paved 2 Suburban Description Code Appraised Assess 6 Septic COMMERC. 3160 444,500	282, 2,	282,000 2,500			COM LAI		4	AL	UPPLEMEN	S			L DOW HWY	299 HAROLD
	sessed 444	500	Appra		COMMER	burban	_	1 Paved	ic			WATER IC	CKS SPRING	NATURAL RO


	Code BAS First Floor SDA Store Disc	OB - ON Code Description PAV1 PAVING-ASPH	I oral Batns Heat/AC Frame Type Baths/Plumbing Ceiling/Wall Rooms/Prtns Wall Height % Comn Wall 1st Floor Use:	Interior Floor 1 Interior Floor 2 Heating Fuel Heating Type AC Type Bldg Use Total Rooms Total Bedrms	Occupancy Exterior Wall 1 Exterior Wall 2 Roof Structure Roof Cover Interior Wall 1 Interior Wall 2	Vision ID 1405 Element Style: Model Grade Stories:
	lav b	ption L	00 02 02 06 03 12.00 0.00	02 05 05 3160	1.00 08 25 03 01	1 03 48 18 0
H Gross I iv / I pase Area	BUILDING SUB	OB - OUTBUILDING & YARD ITEMS(L) ription	NONE WOOD FRAME AVERAGE CEIL & WALLS ABOVE AVERAGE	Concr-Finished Oil Hot Water Central COMM WHSE	Wood on Sheath Vinyl Siding Gable/Hip Metal/Tin Drywall/Sheet	CONSTRUCTION DETAIL Cd Description 48 Warehouse 94 Commercial 03 Average
3 4440	-AREA SUM Living Area Living Area 2,352 1 088	0022	Functional C Economic O Trend Facto Condition Condition % Percent Goc PCNLD Dep % Ovr Dep Ovr Con	Year Built Effective > Depreciat Remodel Year Fam Depreciati	Code 3160	
3 444	MARY SEC Floor Area 2,352 1 088	Misc Imp Ovr Misc Imp Ovr Comment Cost to Cure Ovr Cost to Cure Ovr Comment Cost to Cure Ovr Comment Cost to Cure Ovr Comment Cond. Cd % Good Grade 50	Functional Obsol Economic Obsol Trend Factor Condition Condition % Percent Good RCNLD Dep % Ovr Dep Ovr Comment	Year Built Effective Year Built Effective Year Built Remodeled Rating Year Remodeled Depreciation %	8	CONSTRU Element
2	35 ea 1	nment Comment EXTRA FE od Grade	-	7	Description WHSE T/MARKET VALUE	Cd Cd
	Unit Cost Undeprec Value	Alisc Imp Ovr Alisc Imp Ovr Comment Alisc Imp Ovr Comment Alisc Imp Ovr Comment Alisc Imp Ovr Comment Alisc Imp Ovr Alisc Imp Ov	0 0 1 1 86 205,500	1996 2001 G		Bldg # 1 CONSTRUCTION DETAIL (CONTINUED) ament Cd Description
			68 SDA 68	20 68 BAS 24	36	Sec # 1 of 1 Card # 1 of BAS 20
distribution and an artistic and a state of	MATURAL ROCKS LIGICO.		16	24		of 2 Print Date 11/14/2023 2:33:11 P


												H		
				The state of the s								7		
2.21 96,100	0	Ē		TOPO	1.000	0.50	<u>و</u>	5 1.80000	2.45	43,560 SF		ISE C/I	COMM WHSE	2 3160
Adj Unit Pric Land Value	Location Adjustment		Notes		Nhbd Ad	Cond. Nbhd.	Site Index	I. Factor	Unit Price	Land Units	Land Type I	Zone		B Use Code
					CTION	LINE VALUATION SECTION	LAND LINE V	L						
i diboori result	- 700		70		Collina	-	\rightarrow	_		, allocativ	000	\dashv	10000	3
STORY Purpost/Besult	IS	d d	Date	ants	Comme	omn	omp Date Comp	te % Comp	Insp Date	Amount Insp Date %	Description	Type I I	Issue Date	Permit Id
729000.00	el Value	Total Appraised Parcel Value	Total Ap	===										
		1 Method	Valuation Method											
729,000	el Value	Exemption	Exemption											
1		Special Land Value	Special L						0110					
282,000	e (Bldg)	Appraised Land Value (Bldg)	Appraise						NOTES	2			1	0001
	ue (Bldg)	Appraised At (B) Value (Bidg) Appraised Ob (B) Value (Bidg)	Appraise	유	Batch		Tracing	KHOOD	B	B B		Nbhd Name	ď	Nbhd
444,500	e (Card)	Appraised Bldg. Value (Card)	Appraise						<u> </u>	0.00	Total			
SUMMARY	APPRAISED VALUE SUMMARY	Al												
				Comm Int	Amount			Description	Code	Amount		Description	le	Year Code
Total 602900	729000 Total 729000 Total To	ture acknowle	729000 This signal	Total	S	HER ASSESSMEN	OTHER !	-			S	EXEMPTIONS		
3160 3160 3160	435,000 165,400 2,500		444,500 282,000 2,500	3160 3160 3160	T	252,000 00 0 1A 65,000 1P	<	002 002 002	04-17-2002 02-04-1999 03-19-1996	9411 0037 7754 0002	-	TISCHNER STEVEN V HOSUE AUBREY REVOCABLE TRUST HOSUE AUBREY	TEVEN V REY REVOC.	TISCHNER STEV HOSUE AUBREY HOSUE AUBREY
Year Code Assessed	Code Assessed	Year Co	Assessed Assessed	Code	Year	PRICE	VII SALE		SALE DATE	-12	3	WNERSHIP	RECORD OF OWNERSHIP	NATION DO
	729,000 729,000	729	Total				Assoc Pid#	Ass		37-3-1	PHOTO GIS ID			
VISION							HEART TIF	THE			STYLE GROSS EFFEC	03903	ME	ELIOT
2,500 ELIOT, ME	2,500 2,5		3160	COM LAND	COMM		PRECINC		SUPPLEMENT		Alt Prol ID	~	L DOW HW	299 HAROLD L DOW HWY
500	500	44	3160	ERC.	COMM				otic	6 Septic		NAT CHAL HOCKS STRING WATER IC	JONO OF AIN	NAI UDAL DI
	d Assessed	Code Appraised	Code	cription	Des	Suburban	HUAD 2	1 Paved	Vell	5 V	1 Level	NEH IC	DOCKE SPRING W	NATION DO

Code First Floor	e: s sing	Exterior Wall 1 Exterior Wall 2 Roof Structure Roof Cover Interior Wall 2 Interior Floor 1 Interior Floor 1 Interior Floor 2 Heating Fuel Heating Type Bldg Use Total Bodrms Total Bedrms Total Baths Heat/AC Frame Type	Style: Model Grade Stories: Occupancy
	nbing 01 ins 01 int 20.00 Vall Jse: OB - OUT	03 01 03 05 03 02 04 04 03 3160	48 94 03 1 1.00
BUILDING SUB-	01 LIGHT 00 NONE 01 LIGHT 20.00 Pription LB Units Unit Price Yr Bit	Pre-finsh Metl Gable/Hip Metal/Tin Drywall/Sheet Concr-Finished Oil Forced Air-Duc Central COMM WHSE NONE	CONSTRUCTION DETAIL Cd Description 48 Warehouse 94 Commercial 03 Average 1.00
BUIL DING SUB-AREA SUMMARY SECTION In Living Area Floor Area Eff Area 4,800 4,800 4,800 4,800	Condition Condit	Code Des 3160 COMM WHSE 3160 COMM WHSE COST / MA RCN Functional Obsol Economic Obsol	CONSTRUCTIO Element Cd
TION Eff Area Unit Cost Undeprec Value 0	t 100 239,000 t ment RA FEATURES(B) Grade Adj Appr. Value	RKET V	N DETAIL (CONTIN Descrip
		60	BAS
	80		80 2 Filli Date 11/14/2023 2:33:12 Fi









From: Kalinich, Jeffrey C < Jeffrey.C.Kalinich@maine.gov>

Sent: Monday, December 4, 2023 2:40 PM **To:** Cole Peters < CPeters@sebagotechnics.com> **Cc:** Shawn Frank < sfrank@sebagotechnics.com>

Subject: RE: [External] Julie Lane, Eliot- Shoreland Zone Map

Cole,

Thanks for the additional photos and information. It appears you are considering all the relevant factors in determining the transition to a forested wetland. It's hard to see with just one photo.

I have not heard from the Town yet.

Jeff

Jeffrey C. Kalinich
Assistant Shoreland Zoning Coordinator
Maine Department of Environmental Protection
312 Canco Road
Portland, Maine 04103
Ph. (207) 615-7044
Fax. (207) 822-6303
www.Maine.gov/dep

1

From: Cole Peters < CPeters@sebagotechnics.com>

Sent: Monday, December 4, 2023 2:14 PM

To: Kalinich, Jeffrey C < <u>Jeffrey.C.Kalinich@maine.gov</u>> **Cc:** Shawn Frank < <u>sfrank@sebagotechnics.com</u>>

Subject: RE: [External] Julie Lane, Eliot- Shoreland Zone Map

EXTERNAL: This email originated from outside of the State of Maine Mail System. Do not click links or open attachments unless you recognize the sender and know the content is safe.

Hi Jeff-

Simillar to the case for Photo 3, yes there is a bit of a transition but ... (I will explain with following photos)



Left (west) of Photo 6.

Right (east) of Photo 6.

Along both (west and east) sides of the narrow finger of wetland along Julie Lane there is a transition from trees > shurbs > emergents that is similar to Photo 3. However, due to the narrow width of the finger, the transition is not as wide or distinct and the red maple tree canopy hangs over the finger from both sides. There is a shrub understory upslope (north) of the covertype boundary identified in Photo 6 but is with overhead tree canopy. On the west side of the finger, based on stumps and remaining sections of log, trees were also recently cut to maintain clearance separation directly below the overhead distribution line along Julie Lane.

Below is an upslope (northward) view of the inverted V shown on the map that marks (pink flag) the transition from emergent (cattail) in foreground to woody (alder and red maple) behind. Distinctly different here also, versus the shrubs along the main stem of wetland along Great Creek (Photo 2), is that the trees and alder are not growing in standing water.



Photo 5 is taken upslope (north) of above and is a view in the opposite direction looking toward Great Creek.

These are the best additional views I have on hand.

Don't hesitate to give me a call if that is simpler way to discuss and understand.

Thank you,

Cole

Cole Peters, Pws, cg

Environmental Division Manager

An Employee-Owned Company
75 John Roberts Rd., Suite 4A, South Portland, ME 04106
Office: 207.200.2100 | Direct: 207.200.2125 | Mobile: 207.671.6781
cpeters@sebagotechnics.com | www.sebagotechnics.com





From: Kalinich, Jeffrey C < Jeffrey.C.Kalinich@maine.gov >

Sent: Monday, December 4, 2023 1:13 PM

To: Cole Peters < <u>CPeters@sebagotechnics.com</u>> **Cc:** Shawn Frank < <u>sfrank@sebagotechnics.com</u>>

Subject: RE: [External] Julie Lane, Eliot- Shoreland Zone Map

Hi Cole,

Thanks for the update. It appears there is a substantial difference between what was mapped and what is currently present. The only question I have is regarding photo 6. From the photo it is difficult to determine if there is a PSS transition between PEM and PFO. Do you have any other photos of this area?

Thanks,

Jeff

Jeffrey C. Kalinich
Assistant Shoreland Zoning Coordinator
Maine Department of Environmental Protection
312 Canco Road
Portland, Maine 04103
Ph. (207) 615-7044
Fax. (207) 822-6303
www.Maine.gov/dep

From: Cole Peters < CPeters@sebagotechnics.com>

Sent: Friday, December 1, 2023 5:11 PM


To: Kalinich, Jeffrey C < <u>Jeffrey.C.Kalinich@maine.gov</u>>
Cc: Shawn Frank < <u>sfrank@sebagotechnics.com</u>>
Subject: RE: Julie Lane, Eliot- Shoreland Zone Map

EXTERNAL: This email originated from outside of the State of Maine Mail System. Do not click links or open attachments unless you recognize the sender and know the content is safe.

Hi Jeff,

I just noticed that when file size was reduced to create the pdf file sent below that on Photo 6, the shape of the yellow line boundary between PFO and PEM was affected also and goes straight across the image.

Below is how Photo 6 was intended to appear where the arcuate line between PFO and PEM corresponds to the inverted V in the blue GPS line on the map accompanying the memo.



Photograph 6: Northward upgradient view from the PEM marsh in foreground with transition to forested PFO wetland that extends along Julie Lane on left.

Enjoy the weekend!

Cole
Cole Peters, PWS, CG
Environmental Division Manager
An Employee-Owned Company
75 John Roberts Rd., Suite 4A, South Portland, ME 04106
Office: 207.200.2100 | Direct: 207.200.2125 | Mobile: 207.671.6781
cpeters@sebagotechnics.com | www.sebagotechnics.com





From: Cole Peters

Sent: Friday, December 1, 2023 1:54 PM

To: 'Kalinich, Jeffrey C' < <u>Jeffrey.C.Kalinich@maine.gov</u>>
Cc: Shawn Frank < <u>sfrank@sebagotechnics.com</u>>
Subject: RE: Julie Lane, Eliot- Shoreland Zone Map

Hi Jeff-

Thank you again for you response below.

As described in my attached memo and displayed on the accompanying map, I have since been to the Site to verify the edge of wetland as well as vegetative covertypes, in comparison to what appears on the Town of Elliot Shoreland Zone Map.

The Department"s input on the relationship between Site conditions and what is displayed on the Town map will be relied on by the Town to make a determination about the extent of Shoreland Zone jurisdiction at Lot 37-3-1.

Please let me know if you have any questions.

Thank you,

Cole

Cole Peters, PWS, CG
Environmental Division Manager
An Employee-Owned Company
75 John Roberts Rd., Suite 4A, South Portland, ME 04106
Office: 207.200.2100 | Direct: 207.200.2125 | Mobile: 207.671.6781
cpeters@sebagotechnics.com | www.sebagotechnics.com





This notice and disclaimer regards the transmittal and use of electronic files generated and forwarded by Sebago Technics, Inc. This message contains confidential information and is intended only for the individual named. If you are not the named addressee, you should not disseminate, distribute or copy this email. Please notify the sender immediately by email if you have received this email by mistake and delete this email from your system. Email transmission cannot be guaranteed to be secure or error-free, as information could be intercepted, corrupted, lost, destroyed, arrive late or incomplete, or contain viruses. The sender, therefore, does not accept liability for any errors or omissions in the contents of this message which arise as a result of email transmission. If verification is required, please request a hard-copy version. The information contained in these electronic files is privileged and confidential and is intended only for the use of the individual or entity stated in the address above. Any dissemination, distribution or copying of these electronic files is strictly prohibited. The recipient of the electronic file acknowledges and consents to the fact that the sender, Sebago Technics, Inc. makes no claim that electronic files are current, accurate or correct. Any use or reuse of the electronic file in any manner whatsoever

From: Kalinich, Jeffrey C < Jeffrey.C.Kalinich@maine.gov >

Sent: Thursday, November 9, 2023 2:46 PM **To:** Cole Peters < <u>CPeters@sebagotechnics.com</u> > **Subject:** RE: Julie Lane, Eliot- Shoreland Zone Map

CAUTION: This email originated from outside of the organization. Do not click links or open attachments unless you recognize the sender and know the content is safe.

Hi Cole,

It was good discussing Eliot's shoreland zoning map in the vicinity of Julie Lane and the Dow Highway. The NWI map raises questions regarding the finger of wetland on Eliot's map along Julie Lane. The finger of wetland mapped on Eliot's map may be something that was missed by the NWI, but identified by the mapper for Eliot. I recommend you verify the edge of the freshwater wetland in that area and compare it to what is mapped by Eliot. If it is significantly different than what is mapped, then Eliot's shoreland map will need to be amended to reflect the correct edge of the freshwater wetland. If it is a matter of identifying the edge of the freshwater wetland on the lot, that may be able to be accomplished as part of the permit review process.

Let me know if you have any additional questions.

Jeff


Jeffrey C. Kalinich
Assistant Shoreland Zoning Coordinator
Maine Department of Environmental Protection
312 Canco Road
Portland, Maine 04103
Ph. (207) 615-7044
Fax. (207) 822-6303
www.Maine.gov/dep

From: Cole Peters < CPeters@sebagotechnics.com > Sent: Wednesday, November 8, 2023 11:29 AM

To: Kalinich, Jeffrey C < Jeffrey.C.Kalinich@maine.gov > Subject: Julie Lane, Eliot- Shoreland Zone Map

EXTERNAL: This email originated from outside of the State of Maine Mail System. Do not click links or open attachments unless you recognize the sender and know the content is safe. Hi Jeff,

Thinking about it more after leaving you my voice message today, I thought that you having maps before you would be a good way for us to both be on the same page to discuss mapping near Julie Lane below.



Please call me at your earliest convenience.

Thank you,

Cole

Cole Peters, PWS, CG

Environmental Division Manager

An Employee-Owned Company
75 John Roberts Rd., Suite 4A, South Portland, ME 04106
Office: 207.200.2100 | Direct: 207.200.2125 | Mobile: 207.671.6781
cpeters@sebagotechnics.com | www.sebagotechnics.com





This notice and disclaimer regards the transmittal and use of electronic files generated and forwarded by Sebago Technics, Inc. This message contains confidential information and is intended only for the individual named. If you are not the named addressee, you should not disseminate, distribute or copy this email. Please notify the sender immediately by email if you have received this email by mistake and delete this email from your system. Email transmission cannot be guaranteed to be secure or error-free, as information could be intercepted, corrupted, lost, destroyed, arrive late or incomplete, or contain viruses. The sender, therefore, does not accept liability for any errors or omissions in the contents of this message which arise as a result of email transmission. If verification is required, please request a hard-copy version. The information contained in these electronic files is privileged and confidential and is intended only for the use of the individual or entity stated in the address above. Any dissemination, distribution or copying of these electronic files is strictly prohibited. The recipient of the electronic file acknowledges and consents to the fact that the sender, Sebago Technics, Inc. makes no claim that electronic files are current, accurate or correct. Any use or reuse of the electronic file in any manner whatsoever